# Consultation Statement Appendices 1 - 10

# Appendix 1 Call for Sites Site Submission Form



# Invitation to submit sites for consideration within the Cherwell District Housing and Economic Land Availability Assessment (HELAA) and Brownfield Land Register (BLR)

Please complete this form if you would like to submit a site (land and/or buildings) for consideration, of at least 0.25 hectares in area, or which might be capable of accommodating at least 5 dwellings or at least 500 square metres of employment floor space or a site for gypsies and travellers or travelling showpeople. An appropriately scaled OS map showing the boundaries of the site must be provided. This form can also be used to provide updates on existing HELAA or BLR sites. A separate section for Local Green Space submissions is available at the end. Please complete as much information as possible on the site submission form below.

The current 2018 HELAA can be viewed at <a href="www.cherwell.gov.uk/helaa">www.cherwell.gov.uk/helaa</a>, and the BLR at <a href="www.cherwell.gov.uk/info/33/planning-policy/384/brownfield-land-register">www.cherwell.gov.uk/info/33/planning-policy/384/brownfield-land-register</a>.

## Housing and Economic Land Availability Assessment (HELAA)

Local planning authorities are required to assess the amount of land that is available for housing and economic development in their areas. The HELAA is a technical study that determines the suitability, availability and achievability of land for development. It is an important evidence document to inform plan-making. It does not establish policy nor does it determine whether a site should be allocated for future development.

# **Brownfield Land Register (BLR)**

Local planning authorities are required to prepare, maintain and publish a Brownfield Land Register. The HELAA is used to inform Part 1 of the register which contains previously developed sites that have been assessed as being suitable, available and achievable for residential development. The register is reviewed at least once a year.

Subject to a process of publicity, notification and consultation, the Council can formally decide to add sites from Part 1 of the register onto a Part 2. 'Allocation' on Part 2 of the register results in a grant of 'Permission in Principle'. Permission in Principle is limited to the location, land use and amount of development. It can only be granted for housing-led developments. An application for 'Technical Details Consent' must be applied for and granted before development can proceed.

Submissions should be sent to:

Planning Policy, Conservation and Design Team
Cherwell District Council
Bodicote House
Bodicote, Banbury
Oxfordshire, OX15 4AA

01295 227985 planning.policy@cherwell-dc.gov.uk



# HOUSING AND ECONOMIC LAND AVAILABILITY ASSESSMENT / BROWNFIELD LAND REGISTER - SITE SUBMISSION

# **Important:**

Legal Ownership

Information provided, including the names of those making submissions, may be made publically available. Submissions cannot be made anonymously. Personal information (such as addresses (other than of the suggested site), telephone number and email address) will not be published.

The information provided will be used for the purpose of preparing planning policy documents and supporting evidence. It may be provided to consultants, consultees and other Council service areas involved in the production of planning policy documents. Information may also be considered as part of the wider Oxfordshire Plan 2050.

Your details will be added to our consultation mailing list which means that you will be automatically notified of future planning policy consultations by the Council. If you wish to be removed from our mailing list, please contact us. Your information will be processed in accordance with the Council's Privacy Notice, a copy of which is available upon request.

Owner's Name	
(Please provide details of all	
owners to inform assessment of	
availability and achievability)	
3,	
Owner's Address	
Owner's Contact Details	
(unless using an agent)	
Is the site in single	
ownership?	
-	
Is there a developer option on	
the site which can be	
disclosed? (please provide	
details)	
•	
Agent Details (where applicable	
Agent's Name	
Agent's Name	
Agent's Address	
Agent's Address	
Agent's Contact Details	
Agont 3 Contact Details	
If you are not the owner, has	
the owner been made aware of	
this submission?	
นแอ อนมแแออเบน :	



Site Information			
Site address			
Grid reference			
Total Site area (hectares)			
Developable site area (the area of the site capable of being developed in hectares). Please provide a supporting plan / show on the location plan			
Has the site been submitted through the Oxfordshire Plan 2050 during the consultation in 2019?			
Land Use and Planning			
Brownfield/Greenfield/Mix			
Current upo of the site (o.g.			
Current use of the site (e.g. vacant, agriculture, employment –			
include use class if known)			
Past uses			
Current planning status e.g. with planning permission, no			
planning permission, allocated in			
the Local Plan (include application number if known)			
Relevant planning history			
What are the surrounding	North:		
uses?	East:		
	South:		
	West:		



Current Policy / Physical Constra	aints		
Local Plan Context/Designations			
		Provide Details	
Do you consider the site to be wi	ithin a built-up area?		
Does the site fall within the Gree	n Belt?		
Does the site fall within an Area of Beauty?	of Outstanding Natural		
Does the site fall within Flood Zo			
Does the site fall within a Registe	ered Battlefield?		
Does the site fall within a Historic	c Park and Garden?		
Does the site fall within a Site of	Special Scientific Interest?		
Does the site contain any ecological interest?			
Does the site contain any designated heritage assets? (e.g. listed buildings, scheduled monuments, conservation area)			
Is there any known contaminatio	n on site?		
Is the site affected by any physic	al constraints?		
Any legal or ownership issues the development?	at may prevent		
Other			
Accessibility			
,			
Public Transport Accessibility (e.g. range of means of transport and frequency of service)			
Access to Services and facilities (e.g. employment, retail, leisure, health, school, post office)			
Access to the site (vehicle and pedestrian access)			



Suggested Development – Please provide justification			
Suggested potential type of development (e.g. economic development uses – retail, leisure, cultural, office, warehousing etc; community facilities; residential – by different tenures, types and needs of different groups such as older people housing, private rented housing, travellers and people wishing to build or commission their own homes)			
Number of dwellings or employment floorspace/area suggested?	Minimum –  Maximum –		
Is the site Suitable? Are there any barriers to delivery and if so, how can these be overcome?			
Is the site Available? Are there any barriers to delivery and if so, how can these be overcome?			
Is the site Achievable? Are there any barriers to delivery and if so, how can these be overcome?			
Indicative timescale to complete and reasons	0-5 years - 6-11 years - 11-15 years - Over 15 years -		
Other considerations: Appropriateness and likely market attractiveness for the type of development proposed Contribution to regeneration priority areas Environmental/amenity impacts experienced by would be occupiers and neighbouring areas			
How will the site be delivered? Single developer, multiple developers, etc			

# Appendix 2 Application to Propose a Local Green Space for Designation



### APPLICATION TO PROPOSE A LOCAL GREEN SPACE DESIGNATION

Please complete this form if you would like to put forward any sites that you would like to be considered for designation as a Local Green Space in the Cherwell Local Plan Review.

Please complete the relevant boxes below providing evidence to support your application. The Council requires evidence as to why an area is of particular significance to the local community. The Council reserves the right to request additional evidence where needed.

A separate form should be completed for each site being proposed.

An appropriately scaled OS map showing the boundaries of the site must be provided.

# **Important:**

Information provided, including the names of those making submissions, may be made publically available. Submissions cannot be made anonymously. Personal information (such as addresses (other than of the suggested site), telephone number and email address) will not be published.

The information provided will be used for the purpose of preparing planning policy documents and supporting evidence. It may be provided to consultants, consultees and other Council service areas involved in the production of planning policy documents. Information may also be considered as part of the wider Oxfordshire Plan 2050.

Your details will be added to our consultation mailing list which means that you will be automatically notified of future planning policy consultations by the Council. If you wish to be removed from our mailing list, please contact us. Your information will be processed in accordance with the Council's Privacy Notice, a copy of which is available upon request.

Submissions should be sent to:

Planning Policy, Conservation and Design Team
Cherwell District Council
Bodicote House
Bodicote, Banbury
Oxfordshire, OX15 4AA

01295 227985 planning.policy@cherwell-dc.gov.uk



		NORTH OXFORDSHIRE		
Contact Details				
Name				
Organisation (where relevant)				
Address				
Postcode				
Telephone number				
Email address				
Site Details				
Name and address of proposed site				
(please attach a site plan showing boundaries, access to the site and area that the site will serve)				
Site area (ha)				
Owner of the site				
Is the owner aware of the proposal to designate their land?				
Is the owner supportive of the proposal to designate their land?				
Site History				
What is the site currently used for?				
Is the proposal to designate the site as a Local Green Space supported by any of the following:  • Parish / Town Council  • Local Community Groups  • Community Leaders e.g. ward members, County Councillors, MPs, etc				
If yes, please provide details.				



The Designation Tests	
Test 1:	
Does the site already have planning permission for development? If yes, please provide details.	
Test 2:	
Is the site allocated for development in the Local Plan or a Neighbourhood Plan?	
Test 3:	
Is the site reasonably close to the community it serves?	
Test 4:	
Can the site be shown to be demonstrably special to the local community?	
The proposed designation of spaces must be based on evidence to demonstrate why the green area is demonstrably special to the local community.	
To help on this assessment please complete the relevant boxes below providing evidence to support your answer.	
Test 5:	
Is the site an extensive tract of land? (Please provide details of the size of the site in hectares)	
Test 6:	



		NORTH OXFORDSHIRE	
If site/space was designated can the site endure beyond the end of the plan period?			
What are the owner's long term plans for the site?			
Is there a management plan in place for the site?			
Who will be responsible for the on-going maintenance of the site?			
A.I.P.C 11.6			
Additional Information			
Please provide any other information that you consider would be helpful to the assessment.			
When completed please send this form to	:		
Planning Policy, Conservation and Design Team Cherwell District Council Bodicote House Bodicote, Banbury Oxfordshire, OX15 4AA			
01205	227085		
01295 227985 planning.policy@cherwell-dc.gov.uk			
<u>pianning.policy@cherwell-uc.gov.uk</u>			
Signature:			
Date:			

# **Appendix 3 Public Notice**

# CHERWELL DISTRICT COUNCIL PLANNING POLICY CONSULTATION 29 SEPTEMBER 2021 TO 10 NOVEMBER 2021

### **Planning for Cherwell**

# Cherwell Local Plan Review – Community Involvement Paper 2: Developing our Options Consultation Paper

Consultation is now being undertaken to inform a review of the adopted Cherwell Local Plan 2011-2031 which is now five years old. The Local Plan Review is a chance to develop new policies for matters including: the climate emergency; creating a built environment that promotes healthy lifestyles; achieving net increases in biodiversity; supporting town centres; and rural housing.

The Options Consultation Paper proposes a place and people-based vision for the district with a focus on developing a sustainable local economy, meeting the climate change challenge and healthy place shaping. The paper includes a place-based discussion of Banbury, Bicester, Kidlington, Upper Heyford and the rural areas.

The Options Consultation Paper is being published and comments are invited. The Options Paper and related documents, including an interim Sustainability Appraisal Report and representation form, are available to view online at www.cherwell.gov.uk/planningpolicyconsultation.

### **Inspect the Documents**

Online at: www.cherwell.gov.uk/planningpolicyconsultation

If anyone has difficulty accessing the documents online, they can contact the Planning Policy Team for assistance on 01295 227985 or email planning.policy@cherwell-dc.gov.uk.

## During opening hours at:

Cherwell District Council Offices, Bodicote House, White Post Road, Bodicote, Banbury, OX15 4AA

Banbury Library, Marlborough Road, Banbury, OX16 5DB

Woodgreen Library, Woodgreen Leisure Centre, Woodgreen Avenue, Banbury, OX16 0AT

**Bicester Library**, Franklins House, Wesley Lane, Bicester, OX26 6JU

Kidlington Library, Ron Groves House, 23 Oxford Road, Kidlington, OX5 2BP

Adderbury Library, Church House, High Street, Adderbury, OX17 3LS

Deddington Library, The Old Court House, Horse Fair, Deddington, OX15 0SH

Hook Norton Library, High Street, Hook Norton, OX15 5NH

### **Submitting Comments**

Comments on the Options Consultation Paper and the interim Sustainability Appraisal Report can be made online via: <a href="https://letstalkcherwellgov.uk.engagementhq.com">https://letstalkcherwellgov.uk.engagementhq.com</a> or can be sent:

By email to PlanningPolicyConsultation@cherwell-dc.gov.uk

Or by post to:

Planning Policy Team, Planning Policy, Conservation and Design,

Cherwell District Council, Bodicote House

Bodicote, Banbury, OX15 4AA.

Comments should be received no later than 11.59pm on Wednesday 10 November 2021. Any comments received will be made publicly available. Personal details will be protected although it may be necessary to disclose these to a Planning Inspector appointed by the Secretary of State, at a later date.

YVONNE REES, CHIEF EXECUTIVE

# **Appendix 4 Consultation Poster**

# Cherwell Local Plan Review

# **Planning** for Cherwell

Tell us what you think.







Wherever you live in the district, we'd like to hear your views on the issues and choices that affect us all:

The natural environment

- The image of the future we are proposing.
- Our ideas to shape new planning policies for the district.
- The choices available for shaping

Retail and town centres

Community

facilities

New housing

and directing new development.



# Have your say

The community involvement options paper is open for comments from 29 September to 10 November 2021.



The documents are available to view online or at libraries throughout Cherwell



# Appendix 5 Consultation Flyer

Cherwell Local Plan Review

# **Planning for Cherwell**

# **Developing our options**

# **Public consultation**

29 September to 10 November 2021



Scan me







# What is this consultation about?

- Cherwell District Council has started work on a new plan for the district called the Cherwell Local Plan Review.
- We are currently seeking views on our second Community Involvement Paper for this plan.
- The paper discusses a number of issues that affect the area including; climate change, new housing, retail and town centres, the natural environment, community facilities, design and the choices we need to make for the plan. We want to hear your views on this document.

# Tell us what you think.

# View and comment on the documents.



letstalk.cherwell.gov.uk/cherwell-local-plan-2021

# **Submit your comments to:**



Planning Policy Team, Cherwell District Council, Bodicote House, White Post Rd, Bodicote, Banbury OX15 4AA



Our new local plan will cover the whole district including Banbury, Bicester, Kidlington and the rural areas.

The plan will show areas and sites for development, such as for new homes, offices, shops, and community facilities. It will set out how valuable historic and natural environments will be protected.



At this stage we are asking you to look at the Community Involvement Paper and tell us what you think about our:

- Draft vision an image of the future that we are seeking to create.
- Draft objectives these will deliver the vision and will guide our new planning policies for the district.
- Options choices for shaping and directing new development.

# **Key dates**

29 September

Consultation opens.



10 November

Closing date for comments.



**November** 



Summer 2022 We will use the comments and feedback we receive at this stage to produce a draft plan.

draft plan consultation.

# Tell us what you think.

For more information or assistance with accessing the consultation documents:



01295 227985 or



planning.policy@ cherwell-dc.gov.uk



# Appendix 6 Representation Form

## **Representation Form**

Cherwell District Council has prepared a document called *Community Involvement Paper 2: Developing our Options* which is the second stage of consultation to inform a new district wide Local Plan.

This consultation paper sets out what has changed since we first consulted, and the current options we are considering for preparing the Cherwell Local Plan Review. There will be other options we will need to consider as we progress, and other plans and programmes become firmer. Some of the options we have identified may also need refinement.

This stage of plan making is about developing our thinking and gathering evidence. The responses to this consultation are an important part of that process and will help shape our new Local Plan. Having previously consulted on issues, we once again wish to ensure that a wide cross-section of views is obtained in identifying and examining our development and policy options.

We are also inviting comments on our emerging evidence base, including an Interim Sustainability Appraisal Report.

These documents are available to view for comment from <u>Wednesday 29 September 2021 to 11.59pm Wednesday</u> <u>10 November 2021</u>.

To view the Community Involvement Paper 2 (Developing our Options) and the accompanying Interim Sustainability Appraisal Report and other evidence documents please visit <u>letstalk.cherwell.gov.uk/cherwell-local-plan-2021</u>. **Please note you can also complete this representation form online.** 

Hard copies of the Options Paper and Interim Sustainability Appraisal Report are available for viewing during opening hours at our advertised deposit locations which include Bodicote House, and libraries across the District.

### How to use this form

Please complete Part A in full.

Then complete Part B for each question you wish to comment on.

# PLEASE NOTE THAT ANONYMOUS OR CONFIDENTIAL COMMENTS CANNOT BE ACCEPTED. ANY COMMENTS RECEIVED WILL BE MADE PUBLICLY AVAILABLE.

The information you provide will be stored on a Cherwell District Council database and used solely in connection with the Cherwell Local Plan Review.

Representations will be available to view on the Council's website, but address, signature and contact details will not be included. However, as copies of representations must be made available for public inspection, they cannot be treated as confidential. Data will be processed and held in accordance with the Data Protection Act 2018.

Your details will be added to our mailing list which means that you will be automatically notified of future stages of the local plan preparation process. If you subsequently wish to be removed from our mailing list, please contact us.

# Please return completed forms:

By Email to: PlanningPolicyConsultation@cherwell-dc.gov.uk

**Or by post to:** Planning Policy Team, Planning Policy, Conservation and Design, Cherwell District Council, Bodicote House, Bodicote, Banbury, OX15 4AA.

If you have any questions about completing the form or accessing documents, please telephone 01295 227985 or email <a href="mailto:planning.policy@cherwell-dc.gov.uk">planning.policy@cherwell-dc.gov.uk</a>.

# PART A

	Details of the person / body making the comments	Details of the agent submitting the comments on behalf of another person / body (if applicable)
Title		
First Name		
Last Name		
Job Title (where relevant)		
Organisation (where relevant)		
E-mail Address		
Postal Address		
Post Code		
Telephone Number (optional)		



PART B – Please complete Part B for each option/question you wish to comment on

yo any ohe	orvations to ma	uko on tho dra	oft objectives? W
ave any obse	ervations to ma	ike on the ara	art objectives? wi
	ive any obs	ive any observations to ma	ive any observations to make on the dra



OPTION 3: LOCATION OF EMPLOYMENT LAND -Where do you think employment land should be focused to deliver the jobs needed in Cherwell?

2)	<i>.,</i>
-,	At significant transport interchanges
3)	Mostly on previously developed land, including in less sustainable locations
4)	At the larger villages
5)	A combination of all of the above options
ould	N 4: EMPLOYMENT LAND - When identifying sites for employment land, what be our priority to balance protecting communities and meeting the needs of siness?
ould r bu	be our priority to balance protecting communities and meeting the needs of
ould r bu 1)	be our priority to balance protecting communities and meeting the needs of siness?
ould r bu 1)	be our priority to balance protecting communities and meeting the needs of siness?  Provide sites only for general industry(B2) and distribution (B8)
ould r bu 1)	be our priority to balance protecting communities and meeting the needs of siness?  Provide sites only for general industry(B2) and distribution (B8)  Provide mixed use sites to include general industry, distribution (B2 and B8)



# Planning for Cherwell – the Cherwell Local Plan Review Community Involvement Paper 2: Developing our Options Representation Form QUESTION: SUPPORTING EMPLOYMENT – Are there any other employment policies we should include in the Plan? OPTION 5: TOWN CENTRES & RETAIL - To support our town centres, should we

1)	Provide more flexibility within our town centres for different uses including residential
	development but protect key shopping areas by restricting use to retail, restaurants and cafes

development and other community and leisure uses.	

2) Maximise flexibility within the town centre for different uses including residential



	 Representa			
WN CENTRE I				here other polici
PPORTING OF	ENTRES - Are	e there any lo	ocal town cen	tre and retail rela
	ENTRES - Are	e there any lo	ocal town cen	tre and retail rela
	ENTRES - Are	e there any lo	ocal town cen	tre and retail rela
	ENTRES - Are	e there any lo	ocal town cen	tre and retail rela
	ENTRES - Are	e there any lo	ocal town cen	tre and retail rela
	ENTRES - Are	e there any lo	ocal town cen	tre and retail rela
	ENTRES - Are	e there any lo	ocal town cen	tre and retail rela
	ENTRES - Are	e there any lo	ocal town cen	tre and retail rela
	ENTRES - Are	e there any lo	ocal town cen	tre and retail rela
	ENTRES - Are	e there any lo	ocal town cen	tre and retail rela



	Representation Form	
PTIO	N 6: RATES OF AFFORDABLE HOUSING - Should we	
1)	Increase the percentage requirement of affordable housing required on housing devel	onmar
Τ,	of 10 or more units?	opiliei
2)	Keep the percentage levels of affordable housing the same as in the 2015 Local Plan? (	30% a
-,	Banbury and Bicester, and 35% across the rest of the District)	, <b>5</b> 070 u
PTIC	N 7: AFFORDABLE HOUSING TENURE - Should we	
1)	prioritise the provision of social rented housing above other affordable housing tenure	es?
2)	Keep the same affordable housing tenure mix as set out in the 2015 Local Plan with 70	%
	Affordable and Social Rent and 30% Social Rent?	



# Planning for Cherwell – the Cherwell Local Plan Review Community Involvement Paper 2: Developing our Options Representation Form OPTION 8: HOUSING INTERNAL SPACE STANDARDS - Should we: 1) Introduce a policy which requires all new dwellings to meet the nationally described space standard and if so, should this be a minimum requirement? 2) Introduce a policy which only requires affordable homes to meet the nationally described

space standard and if so, should this be a minimum requirement?

N: SEPARATION DI	l we introduce a p	oolicy requiring I	minimum sepa	ration
			<b>B</b>	_

ON 9: HOUSIN	G ACCESSIBILITY -	- Should we:		
Introduce -	soocibility stands	arde for a propert	ion of now hower	•
	=		ion of new homes?	
Continue to	rely on Building F	Regulations in res	pect of accessibilit	y?
TION: TRAVEI	LING COMMUNIT		e interested to hea	ar if there are any speci
ons within th	e district that wou	uld be suitable to	meet the needs of	Travelling Communitie
ons within the easons why th	e district that wou ese areas are con	uld be suitable to sidered suitable.	meet the needs of How can we best e	
ons within the easons why th	e district that wou ese areas are con	uld be suitable to	meet the needs of How can we best e	Travelling Communitie
ons within the easons why th	e district that wou ese areas are con	uld be suitable to sidered suitable.	meet the needs of How can we best e	Travelling Communitie
ons within the easons why th	e district that wou ese areas are con	uld be suitable to sidered suitable.	meet the needs of How can we best e	Travelling Communitie



# QUESTION: HOUSING POLICIES - Are there any other housing policies we should include in the Plan? For example, is there a need to support alternative methods of construction (e.g. modular homes)?

Planning for Cherwell – the Cherwell Local Plan Review

# **OPTION 10: SUSTAINABLE CONSTRUCTION - Should we**

- 1) Not set further standards in the Cherwell Local Plan leaving this for Building Regulations and the Oxfordshire Plan. or
- 2) Set sustainable design and construction standards for new residential and non-residential development that only meet standards set by Government. or
- 3) Set sustainable design and construction standards for residential and non-residential development in Cherwell above those required by Central Government?



# Community Involvement Paper 2: Developing our Options **Representation Form** QUESTION: RETROFITTING OF HISTORIC BUILDINGS - How should we address the challenges of retrofitting existing building stock balancing this against the need to protect historic buildings?

Planning for Cherwell – the Cherwell Local Plan Review

# **OPTION 11: RENEWABLE ENERGY - Should we**

- 1) Identify and allocate specific sites for renewable energy generation
- 2) Use a criteria-based policy to assess the appropriateness of proposals for renewable energy generation?



mate change?				

QUESTION: GREEN BELT – Are there any local Green Belt matters we need to consider?



# Planning for Cherwell – the Cherwell Local Plan Review Community Involvement Paper 2: Developing our Options **Representation Form** OPTION 12: BIODIVERSITY - Where biodiversity net gain or compensatory measures cannot be achieved on site, should we:

2) Prioritise within Conservation Target Areas/those parts of the Nature Recovery

3) Secure contributions to local environmental bodies undertaking biodiversity

Network where habitat creation and restoration is to be focused

1) Secure as close to the site as possible

enhancement projects within the district

13 nerwell

# **OPTION 13: NATURAL CAPITAL - Should we:**

1)	Include a policy in the Plan requiring major development proposals to be supported by a
	natural capital assessment to demonstrate the impact of the proposals; or
2)	Include a policy in the Plan requiring major development proposals to:
	<ul> <li>a) be supported by a natural capital assessment to demonstrate the impact of the proposals and</li> </ul>
	b) demonstrate environmental net gain; or
3)	Not require major development proposals to be supported by a natural capital assessment.



OF	TIO	N 14: C	CHILDREN'S PLAY - Should we:	
	2)	LAP/LI Provid Seek o minim	nue to provide children's play facilities through a traditional minimum provision EAP/NEAP approach de children's play facilities through minimum provision combined all-age areas of play proportunities to integrate play facilities throughout towns and developments identified and setting expectations through design and other place making policulation of pocket parks, play streets and informal play within open space areas.	ifying
OF	TIO	N 15: C	OUTDOOR SPORTS PROVISION - Should we:	
		1)	Continue with the current policy approach of securing new pitch provision as part strategic development sites	of
		_	Seek to secure and establish sports hubs at our main settlements  Use financial contributions from developers in lieu of on-site provision on strategic to enhance existing facilities, to enable increased use	ic sites



	OCAL GREEN SPACES –  Do you have any comments on the sites submitted for Local Green Space desig
-,	far?
2)	Do you have sites that you consider meet the criteria for Local Green Space designation?
	ROTECTING THE HISTORIC ENVIRONMENT – Are there any specific policies for he g the historic environment that we should include?



## Planning for Cherwell – the Cherwell Local Plan Review Community Involvement Paper 2: Developing our Options **Representation Form** QUESTION: ACHIEVING GOOD DESIGN & 'BEAUTY' - How can the local plan best support improvements in design and target local design codes/guidance that follow?

QUESTION: 20-MINUTE NEIGHBOURHOODS - Do you agree that 20-minute neighbourhoods offer a helpful set of principles for ensuring places are well-designed and sustainable? Are there features that would work in sub-urban or the rural areas?



	Rej	oresentation F	-orm		
carbon technolog What measures v	gy rather thar would help yo	a reduction	in the need	to travel?	
lower emissions?					
	Do you agree with Local Plan Review Should the appropriate Carbon technolog What measures with the carbon technology with the carbo	Local Plan Review?  Should the approach be differ carbon technology rather than	Do you agree with the proposed transport Local Plan Review? Should the approach be different for the recarbon technology rather than a reduction What measures would help you drive less	Do you agree with the proposed transport and connect Local Plan Review?  Should the approach be different for the rural areas, for carbon technology rather than a reduction in the need What measures would help you drive less or use alternative statement of the rural areas.	Do you agree with the proposed transport and connectivity approact Local Plan Review?  Should the approach be different for the rural areas, for example for carbon technology rather than a reduction in the need to travel?  What measures would help you drive less or use alternative transport.

Planning for Cherwell – the Cherwell Local Plan Review

**OPTION 16: DIGITAL INFRASTRUCTURE - Should we** 



Provide a policy with the requirements expected from new development to provide digital connections and be designed to accommodate future digital infrastructure needs (future proofing).

2) 3)	Provide a policy protecting existing telecommunications infrastructure.  Provide a criteria-based policy on the location and mitigation requirements for telecommunications development.
QUESTIO	N: TRANSPORT POLICIES –
	ree with the range of policies and documents we have identified?
Are there	any transport-related policies that we should consider through the Local Plan Review?



OPTION 17: INFRASTRUCTURE DELIVERY - Should we:		
<ol> <li>update the methodology to consider social and environmental benefits of social contributions they make to Climate Action, Healthy Place Shaping, and a Sust Economy?</li> <li>Retain the current methodology?</li> </ol>		d the
And, should we:		
<ul><li>3) Continue to prepare the IDP by place or</li><li>4) look at areas by catchment and how accessible they are?</li></ul>		
QUESTION: DELIVERING INFRASTRUCTURE - Are there other infrastructure policies t include?	hat we sh	ould



## Community Involvement Paper 2: Developing our Options Representation Form

Planning for Cherwell – the Cherwell Local Plan Review

OPTION 18: HOUSING & EMPLOYMENT GROWTH AT BANBURY - If Banbury is identified as a location for growth, should we:

- 1) Consider further urban extensions into the open countryside.
- 2) Limit development at Banbury to protect its landscape setting and maintain separation between the town and surrounding villages

3)	Focus development at an existing or new settlement well connected to Banbury

OPTION 19: BANBURY - DIRECTIONS OF DEVELOPMENT - If additional development is directed to Banbury requiring green field sites

Should we:

- 1) Consider sites to the north of the town.
- 2) Consider sites to the south of the town



- 3) Consider sites to the east of the town (including to the east of the M40 Junction 11)
- 4) Consider sites to the west of the town?
- 5) A combination of any of the above

	AADODTANIT VIIENAKS OE DANIDUDV
	MPORTANT VIEWS OF BANBURY –
	Should we retain and update the policy that protects views of St Mary's Church
۷.	Are there any other specific buildings or locally important views that should be protected through the Local Plan review?



# OPTION 20: BANBURY TOWN CENTRE – ARTICLE 4 DIRECTIONS - To help support the vitality of Banbury's main shopping area, should we

Planning for Cherwell – the Cherwell Local Plan Review

	N 20: BANBURY TOWN CENTRE – ARTICLE 4 DIRECTIONS - To help support the vitality or ry's main shopping area, should we	f
1)	consider steps to remove certain development rights within the town centre to prevent conversion of shops and restaurants to homes without the need for planning permission.	
2)	Allow maximum flexibility of uses under permitted development rules.	

### **OPTION 21: BANBURY CANALSIDE - Should we:**

- 1) Continue to allocate the site for residential led redevelopment involving a transition of the site away from commercial uses to a sustainable, well designed residential area.
- 2) Allocate the site for a more flexible mix of residential and commercial uses creating a sustainable well designed, mixed use area.
- 3) Allocate the site as a regeneration area to provide the most flexibility to the market, but potentially limit the amount of control we have through planning policy around design standards and numbers of homes



	OPEN SPACES - Hov		bury's network	of green spac
facilities could	be protected and e	nhanced?		
r facilities could	be protected and e	nhanced?		
r facilities could	be protected and e	nhanced?		
/ facilities could	be protected and e	nhanced?		
r facilities could	be protected and e	nhanced?		
y facilities could	be protected and e	nhanced?		
lities could	be protected and e	nhanced?		

QUESTION: ADDRESSING INEQUALITY IN BANBURY – Are there other policies we could include to help address inequalities in Banbury?



# Planning for Cherwell – the Cherwell Local Plan Review Community Involvement Paper 2: Developing our Options Representation Form QUESTION: REDUCING CAR DEPENDENCY IN BANBURY - What would help you make fewer trips by car in Banbury?

OPTION 22: HOUSING & EMPLOYMENT GROWTH AT BICESTER – If Bicester is identified as a location for further growth, should we:

- 1) Consider further major urban extensions into the open countryside.
- 2) Limit development at Bicester to protect its setting and maintain separation between the town and surrounding villages



3)	ocus development at an existing or new settlement(s) well connected to Bicester
-	Consider sites to the north of the town,
-	Consider sites to the south of the town,
-	Consider sites to the east of the town,
-	Consider sites to the west of the town? A combination of any of the above
,	Combination of any of the above
	ıld welcome views on any specific sites identified through the call for sites, or suggestic
sit	<b>25.</b>



	Representation Form
~	N 24. DISECTED TOWAR SENTER. A DISECTIONS. Should we
ار	N 24: BICESTER TOWN CENTRE – ARTICLE 4 DIRECTIONS – Should we
	consider the use of an article 4 direction to prevent the conversion of shops and restaur residential?
)	Allow maximum flexibility of uses under permitted development rules
_	
וכ	N 25: BICESTER – COMMUNITY & CULTURAL FACILITIES - Should we
	Identify a specific site(s) to enable the development of cultural facilities for Bicester
	Identify a specific site(s) to enable the development of cultural facilities for Bicester
	Identify a specific site(s) to enable the development of cultural facilities for Bicester
	Identify a specific site(s) to enable the development of cultural facilities for Bicester
	Identify a specific site(s) to enable the development of cultural facilities for Bicester



# Planning for Cherwell – the Cherwell Local Plan Review Community Involvement Paper 2: Developing our Options Representation Form QUESTION: BICESTER'S HERITAGE & HISTORIC BUILDINGS – Are there specific buildings, areas or historic assets that should be specifically protected through the Local Plan?

				k Bicester's ne	twork of gree	en spaces, s
alas, faciliti,						
——————————————————————————————————————	es could be pr	rotected and e	ennanced?			
ріаў тасіпце	es could be pr	rotected and e	ennanced?			
ріаў тасіпце	es could be pr	rotected and e	ennanced?			
ріаў іасіпце	es could be pr	rotected and e	ennanced?			

		PACES IN BICEST		e any views on t	the submitted pr	oposal
JESTION: F Bicester?	REDUCING CAR	DEPENDENCY IN	BICESTER - Wha	nt would help yo	ou make fewer tri	ips by



<b>V</b>	ON: KIDLINGTON INFILL HOUSING – Do you think we need a policy to control the opment of larger dwellings or plots to apartments?  ight be the key criteria in such a policy to understand if the proposal is acceptable?	
	26: KIDLINGTON EMPLOYMENT – Should we:	
	Indertake a small-scale Green Belt review to test whether there are exceptional circ or changes to the Green Belt boundary to accommodate employment uses;  Accommodate employment land needs outside the existing Green Belt boundaries?	umsta



### **OPTION 27: KIDLINGTON CENTRE - Should we:**

1)	Maintain and	protect the	existing	g Kidling	gton village	centre
----	--------------	-------------	----------	-----------	--------------	--------

2) Consider tools such as Article 4 Directions to prevent the conversion of retail and leisure uses to residential

3)	Investigate the potenti	al of expanding the villag	ge centre to include Exeter Close
----	-------------------------	----------------------------	-----------------------------------

QUESTION: REDUCING CAR DEPENDENCY IN KIDLINGTON & THE SURROUNDING VILLAGES - Are there any specific areas or routes that we should prioritise to promote sustainable travel? What might make you make fewer trips by car?



	Representation Form	
- •		
	Explore the potential for creating a network of accessible, and wherever possible, linke spaces around Kidlington	
	spaces around Kidlington	



QUESTION: KIDLINGTON SPORTS, RECREATION AND COMMUNITY NEEDS - Do you have any information that could help us plan for the future sports, recreation and community peeds of the

ea?	
ΤΙΟΙ	N 29: HEYFORD PARK – Should we:
	Allocate further land for housing and employment at Heyford Park (e.g. beyond that planned for)
2)	Limit further development beyond that which is already planned for the plan period.
e wo hers.	uld be interested to understand if some areas/directions for growth are more appropriate th



 O	N 30: HOUSING IN THE RURAL AREAS - If additional development is required should we
	Limit development in the rural areas to that required to meet local needs or  Direct proportionately more development to the rural areas over the plan period to movider district needs
)	N 31: MEETING RURAL HOUSING DEVELOPMENT NEEDS – Should we:
	Work with communities to allocate specific sites to meet identified housing needs or Provide a parish level figure to each area to allow flexibility for Neighbourhood Plannir other community led plans
	Use a combination of the above



	Planning for Cherwell – the Cherwell Local Plan Review
	Community Involvement Paper 2: Developing our Options
	Representation Form
ODTIC	N 22. DEVELODING A DUDAL CETTLEMENT HIEDARCHY. In developing a green continue of
	N 32: DEVELOPING A RURAL SETTLEMENT HIERARCHY - In developing a rural settlement
hierar	chy should we:
1)	Give additional weight to the availability of certain services and facilities (which do you think
	are the most important?)
21	Give additional weight to the accessibility of the settlement to our urban centres by public
۷)	
	transport, walking and cycling?
Please	tell us if there are other factors that we should consider in developing a rural settlement
hierar	chy



### OPTION 33: THE RURAL ECONOMY – In support of the rural economy, including agriculture and tourism, should we

	combination the above?
34: F	IISTORIC & NATURAL ENVIRONMENT – Should we:
1.	Retain the current approach of seeking to conserve and enhance the countrysi landscape character of the whole district
1.	Retain the current approach of seeking to conserve and enhance the countrysic
1.	Retain the current approach of seeking to conserve and enhance the countrysic landscape character of the whole district  Define valued landscapes/landscape features in the district which would be the
1.	Retain the current approach of seeking to conserve and enhance the countrysi landscape character of the whole district  Define valued landscapes/landscape features in the district which would be the
1.	Retain the current approach of seeking to conserve and enhance the countrysi landscape character of the whole district  Define valued landscapes/landscape features in the district which would be the
1.	Retain the current approach of seeking to conserve and enhance the countrysic landscape character of the whole district  Define valued landscapes/landscape features in the district which would be the



TION: NEIGHBOURHOOD PLANNING - How could we best support Neighbourhood Plath the Local Plan in those communities that wish to prepare a plan?  TION: DEVELOPMENT MANAGEMENT POLICIES — Are there other areas where a local pment management policy would be helpful?			КСРГ	escritation re	<u> </u>		
TON: DEVELOPMENT MANAGEMENT POLICIES – Are there other areas where a local							
TON: DEVELOPMENT MANAGEMENT POLICIES – Are there other areas where a local							
TON: DEVELOPMENT MANAGEMENT POLICIES – Are there other areas where a local							
TON: DEVELOPMENT MANAGEMENT POLICIES – Are there other areas where a local							
TON: DEVELOPMENT MANAGEMENT POLICIES – Are there other areas where a local							
TON: DEVELOPMENT MANAGEMENT POLICIES – Are there other areas where a local							
TON: DEVELOPMENT MANAGEMENT POLICIES – Are there other areas where a local							
TON: DEVELOPMENT MANAGEMENT POLICIES – Are there other areas where a local	TION: NICLO	HDOHDHOOD CL	A ALALIA I C	ادادمميادا		الاحاجاء الماسي	الظامم ماس
TON: DEVELOPMENT MANAGEMENT POLICIES – Are there other areas where a local	HON: NEIG	нвоокноор РС	ANNING - HO	w could we	e pest suppo	ert iveignbol	irnood Piar
TON: DEVELOPMENT MANAGEMENT POLICIES – Are there other areas where a local	gh the Loca	l Plan in those co	mmunities t	hat wish to	prepare a p	lan?	
	TION: DEVI	LOPMENT MANA	GEMENT PO	LICIES - Are	e there othe	er areas whe	ere a local
pment management policy would be neipful?							
	opment ma	nagement policy	would be he	eiptul?			



THANK YOU FOR TAKING THE TIME TO RESPOND TO THIS CONSULTATION. PLEASE RETURN THIS FORM BY 11.59PM ON 10 NOVEMBER 2021 BY EMAIL TO: PlanningPolicyConsultation@cherwell-dc.gov.uk

**ALTERNATIVELY, PLEASE SEND BY POST TO:** 

Planning Policy Team
Planning Policy, Conservation and Design
Cherwell District Council
Bodicote House
Bodicote
Banbury
OX15 4AA



## Appendix 7 Proof of Press Adverts (September 2021)

### **PLANNING NOTICES**

CHERWELL DISTRICT COUNCIL PLANNING POLICY CONSULTATION
29 SEPTEMBER 2021 TO 10 NOVEMBER 2021

Planning for Cherwell
Cherwell Local Plan Review – Community Involvement Paper
2: Developing our Options Consultation Paper
Consultation is now being undertaken to inform a review of the adopted Cherwell Local Plan 2011-2031 which is now five years old. The Local Plan Review is a chance to develop new policies for matters including: the climate emergency; creating a built environment that promotes healthy lifestyles; achieving net increases in biodiversity; supporting town centres; and rural housing.

The Options Consultation Paper proposes a place and people-based vision for the district with a focus on developing a sustainable local economy, meeting the climate change challenge and healthy place shaping. The paper includes a place-based discussion of Banbury, Bicester, Kidlington, Upper Heyford and the rural areas

The Options Consultation Paper is being published and comments are invited. The Options Paper and related documents, including an interim Sustainability Appraisal Report and representation form, are available to view online at www.cherwell.gov.uk/planningpolicyconsultation

### Inspect the Documents

During opening hours at:

Online at: www.cherwell.gov.uk/planningpolicyconsultation
If anyone has difficulty accessing the documents online, they
can contact the Planning Policy Team for assistance on
01295 227985 or email planning.policy@cherwell-dc.gov.uk.

Cherwell District Council Offices, Bodi White Post Road, Bodicote, Banbury, OX15 4AA

Banbury Library, Marlborough Road, Banbury, OX16 5DB Woodgreen Library, Woodgreen Woodgreen Avenue, Banbury, OX16 0AT

**Bicester Library**, Franklins House, Wesley Lane, Bicester OX26 6JU

Kidlington Library, Ron Groves House, 23 Oxford Road, Kidlington, OX5 2BP

Adderbury Library, Church House, High Street, Adderbury, OX17 3LS

**Deddington Library**, The Old Court House, Horse Fair, Deddington, OX15 0SH

Hook Norton Library, High Street, Hook Norton, OX15 5NH Submitting Comments

Comments on the Options Consultation Paper and the interim Sustainability Appraisal Report can be made online via: https://letstalkcherwellgov.uk.engagementhq.com or can be sent: By email to PlanningPolicyConsultation@cherwell-dc.gov.uk Or by post to

Planning Policy Team, Planning Policy, Conservation and Design, Cherwell District Council, Bodicote House, Bodicote, Banbury, OX15 4AA.

Comments should be received no later than 11.59pm on Wednesday 10 November 2021. Any comments received will be made publicly available. Personal details will be protected although it may be necessary to disclose these to a Planning Inspector appointed by the Secretary of State, at a later date. YVONNE REES, CHIEF EXECUTIVE

### **MOTORS**

### **FIAT**

### **FIAT STILO ACTIVE 1.4CC**



Tel: 07818531537

### **MAZDA**

### Mazda 6 Estate 1.8L



Tel: 01788 814416

### **MOT TESTING**

### **Banbury MOT & Service Centre** Telephone 01295 700050

Unit 1 | Mead Park | Thorpe Mead | Thorpe Way Industrial Estate Banbury | Oxon | OX16 4RZ

**MUCH MORE THAN JUST** 



MOT Testing Centre | Expert Mechanical Repairs & Servicing All Makes of Car & Light Commercial | Brakes, Clutches Etc Competitive Rates | First Class Service | Tyres & Wheel Balancing

### **MOTORCYCLES WANTED**

**ANY AGE, ANY CONDITION** 

**Fast & Polite Service** 

**Family Run Business** 

**CALL MARK ANY TIME** £ 07957 984191 01604 781187 £

### **MOTORCYCLES**

Anything Considered Inc Classic Bikes, Garages Cleared.

Competitive prices paid.

Tel Marc: 07860 724639

### **MOTORHOMES**



WANTED



### **THE BUYING OF YOUR CUSTOMERS**

Make sure your voice is heard in the marketplace. At JPiMedia we carry multimedia solutions to suit any business of any size.

Call today on 0207 084 5207

and our friendly Classified team will be happy to help.

### **USED CARS**

### **Selling Your Car?**



Advertise with us from just £26 inc VAT this includes 3 weeks in print in the following titles and online

- Banbury Guardian
  - **Daventry Express**
- Leamington Courier
- Rugby Advertiser

Call 0207 0237932 or email classads@jpimedia.co.uk

T&Cs: Private advertisers only, minimum booking of 3 weeks

### **VEHICLES WANTED**

### **LICENSED CAR DISPOSAL**

Phone: 01327 261090 **ELV No: 104274** 

ON SITE WEIGHBRIDGE

ALL VEHICLES WANTED IMMEDIATE PAYMEN
WE UNDERTAKE TO DISPOSE OF YOUR CAR IN OUR AUTHORISED FACILITY

### Wanted

Commercial Vehicles Cars, Vans, trucks, 4x4's SUV's, Lorries company vehicles Anything considered ny make, model, yea or condition. Instant payment! est price quaranteed **Call Thomas** 

07376393703







### Local news delivers for you!

Find your local customer by advertising with your local newspaper.

We carry multimedia solutions to suit any business any size.

Tel: 0207 084 5206



### DON'T JUST DREAM BIG. MAKE IT BIG.



No big business started out big. It's all about finding the people you need to take you higher.

0207 855 7577 sales@jobstoday.co.uk www.jobstoday.co.uk

**Jobs**today

### Motors Trade

### Please email kwgosscarsales@gmail.com

### K W Goss Car Sales

welcome

WWW.KWGOSSCARSALES.CO.UK **Telephone** 01869 277 976

**Bicester Road Service Station, Marsh Gibbon, OX27 0EU** 

ı	17 (67) PEUGEOT PARTNER VAN 850S 1.6 BLUE HDi professional	`
	L1 SWB 5dr (SLD), DIESEL, 28K miles£9	495+VAT
	17 (17) FORD FIESTA 1.5 TDCi 3dr PANEL, VAN, DIESEL, 87K miles£5	995+VAT
	17 (66) VW CADDY 2.0 TDi C20 bluemotion startline, VAN, DIESEL,	
	43K miles £11	595+VAT
	13 (13) FIAT 500 POP, 69K miles	£3495
	13 (13) KIA CEED 1.6 GDi 2 Ecodynamics, 96K miles	£4495
	12 (12) CITROEN C1 1.0 i VT, 51K miles	£2995
	12 (12) FORD FOCUS 1.0 EcoBoost, 69K miles	£4995
	12 (61) KIA RIO 2 1.4, 102K miles	£3495
	09 (59) SMART FORTWO 1.0 passion, 2dr, 56K miles	£3295
	08 (08) VAUXHALL ASTRA SRI, 112K miles	£995
	08 (08) CITROEN PICASSO 1.6, 83K miles	£1695
ı	07 (57) NISSAN QASHQAI 1.6 TEKNA 153K miles	£2695

ALSO AVAILABLE-UP TO 3 YEAR OLD EX MOTABILITY VEHICLES OF MANY TYPES, CALL FOR DETAILS

### **ARRIVING THIS WEEK**

WHEELCHAIR ACCESS VEHICLE

07 (07) CITROEN BERLINGO FORTE 1.4 PETROL, 50K miles, full service history, 2 OWNERS, WHEELCHAIR RAMP + ELECTRIC WINCH

### WE HOPE EVERYONE KEEPS SAFE

### **LOCALLISTINGS**

### **IBLIC** NOTI

**OXFORDSHIRE COUNTY COUNCIL** 

**ROAD TRAFFIC REGULATION ACT 1984 – SECTION 14(1)** 

Notice of Temporary Traffic Order Kidlington, Oxford Canal Towpath Closure Date of Order: 27 September 2021 Coming into force: 4 October 2021

This Order is being introduced because of towpath widening

and resurfacing works which are anticipated to be completed on 26 November 2021. The effect of the Order is to close temporarily the towpath alongside Oxford Canal between the A44 and A40 (between bridges 231 and 230).

Exemptions are included for emergency services and for the works and for pedestrian access to premises which are only accessible from the closed section of bridleway.

Appropriate traffic signs will be displayed to indicate when

the measures are in force. The alternative route for those

affected by the closure is signed locally. This Order will remain in force for a maximum period of 6 months or until the works have been completed whichever is the sooner.

Notice of Temporary Traffic Order Bicester, Buckingham Crescent Prohibition of Driving and Waiting

Date of Order: 11 October 2021

Coming into force: 18 October 2021
This Order is being introduced because of highway improvement work which is anticipated to be completed on 29 October 2021. The effect of the Order is to

temporarily prohibit any vehicle proceeding or waiting ir the length of Buckingham Crescent outside the premises of The Pharmacy and Dominos Pizza. The Disabled Persons

Parking bays are also temporarily suspended during the

period of works. Appropriate traffic signs will be displayed to indicate when the measures are in force. Exemptions are included for emergency services and for the works and

for access to premises which are only accessible from the

The relevant part of the (Oxfordshire County Council (Cherwell District) (Disabled Persons Parking) Order 2007

(as amended) will be temporarily suspended. This Orde

will remain in force for a maximum period of 18 months or until the works have been completed whichever is the

Traffic Regulations Team for the Director for Infrastructure Delivery, County Hall, Oxford OX1 1ND. 0345 310 1111.

(Ref. T9416/RAG)

closed section of road.

To advertise telephone: 01865 420420

or email: reception@ngo.com

Planning Notices | Traffic Notices | Legal Notices | Probate Notices | Other Notices Church and Religious Notices | Tenders and Contracts | Goods Vehicle Operator Licences

### ▶ Goods Vehicle Operator Licences ▶ Legal Notices

### Goods Vehicle Operator's Licence

Eiffage Kier Ferrovial BAM JV trading as Eiffage Kier Ferrovial BAM JV of Exhange House, Midsummer Blvd Milton Kevnes MK9 2EA is applying for a licence to use EKFB JV Gate G, The Bus Park Palmer Avenue, Lower Arncott, Bicester OX25 1QS as an operating centre for 30 goods vehicles and 2 trailers.

Owners or occupiers of land (including buildings) near the operating centre(s) who believe that their use or enjoymen of that land would be affected, should make written representations to the Traffic Commissioner at Hillcrest House, 386 Harehills Lane, Leeds LS9 6NF, stating their reasons, within 21 days of this notice. Representors must at the same time send a copy of their representations to the applicant at the address given at the top of this notice. A Guide to Making Representations is available from the Traffic Commissioner's Office.

localiq.co.uk

### The power of knowing local.

### **Bicester Advertiser**

To discuss your advertising:

01865 425**467** 

bicesteradvertiser.net

### APPLICATIONS THAT REQUIRE STATUTORY ADVERTISEMENT

**▶** Planning Notices

21/02924/CDC — Bicester — Bicester Leisure Centre Queens Avenue Bicester OX26 2NR — Removal of existing biomass equipment, installation of air source heat pump and car port PV panels — Cherwell District Council.

CHERWELL DISTRICT COUNCIL

TOWN AND COUNTRY PLANNING ACTS

21/02940/F — Launton — Box Tree Farm Station Road Launton OX26 5DX — Refurbish and extend existing house. Remove previous modern extensions. Connect to existing outbuilding and bring up to modern standards — Hamilton Gould Associates Ltd\*.

21/02941/LB – Launton – Box Tree Farm Station Road Launton OX26 5DX – Refurbish and extend existing house. Remove previous modern extensions. Connect to existing outbuilding and bring up to modern standards - Hamilton Gould Associates Ltd.

21/03016/F – Islip – Janus Middle Way Islip OX5 2SH – Two storey side extension, single storey rear extension and garage conversion – Mr S Petter\*.

21/03022/F – Launton – 38 Yew Tree Close Launton OX26 5AE – Proposed rear single storey extension ( Re-submission of refused previous application reference 21/02207/F ) – Mr Richard Messenger\*.

21/03025/F – Mixbury – Rectory Cottage Church Lane Mixbury Brackley NN13 5RP—Renovation and refurbishment of the existing dwelling, demolition of some of the outbuildings, new single-storey extension and associated hard and soft landscaping to the driveway and gardens -

hard and soft landscaping to the driveway and gardens Mr & Mrs R Darby\*.

21/03034/DISC — Kidlington — I Alms Houses Church Street Kidlington OX5 2AZ — Discharge of Condition 3 (window details), 5 (replacement stone for windows) and 7 (stone sample for wall) or 20/02442/LB — Mr Stuart Dutson.

21/03065/LB — Launton — Water Moor House Station Road Launton OX26 5DX — Single storey pool building with link

Launton OX26 5DX - Single storey pool building with link to existing barn - Mr Paul Davis.

21/03066/OUT – Finmere – Land West Of Chinalls Close Adj To Banbury Road Finmere – OUTLINE application for up to 30 Dwellings and detailed access from Banbury Road, with all other matters reserved - Miss Katie Christon

21/03080/F — Launton — Building 130 Bicester Heritage Buckingham Road Bicester OX27 8AL — Alterations to four existing doors to replace timber tongue and groove with glass sociated works - Bicester Heritage.

21/03081/LB – Launton – Building 130 Bicester Heritage Buckingham Road Bicester OX27 8AL – Alterations to four existing doors to replace timber tongue and groove with glass

and associated works – Bicester Heritage.

21/03108/DISC – Charlton On Otmoor – Woodbine Cottage
High Street Charlton On Otmoor OX5 2UQ – Discharge of Condition 4 (slate sample) and 5 (doors & windows) of 20/03430/LB – Mr L Tucker.

20/03430/LB—Mr L lucker.

"These are householder applications: any appeal in writing against refusal for planning permission will be sent to the Secretary of State, after which you won't be able to comment further. Full details of these applications may be inspected during normal office hours at the Council Offices, or at https://planningregister.cherwell.gov.uk/. Alternatively, relevant applications have been sent to the respective Clerks to the Parish Councils or Meetings. Representation on the Parish Councils or Meetings. Representation the Farish Coulcils of Meetings. Representation on applications should be sent by the expiry date listed below to the Assistant Director for Planning and Development, Bodicote House, Bodicote, Banbury OX15 4AA. Any representations received cannot be treated as confidential in view of the provisions of the Local Government (Access to Information) Act. 1985. Expiry 21/10/2021

David Peckford – Assistant Director for Planning and

### LOCALIQ

localiq.co.uk

### Did you know in Oxfordshire we can reach up to

of residents across core local markets.\*

\*Source: Telmar Sept 2018

### **Bicester Advertiser**

To discuss your advertising: 01865 425467

bicesteradvertiser.net

### **▶** Planning Notices

### PLANNING POLICY CONSULTATION 29 SEPTEMBER 2021 TO 10 NOVEMBER 2021

### Planning for Cherwell Cherwell Local Plan Review – Community Involvement Paper 2: Developing our Options Consultation Paper

Consultation is now being undertaken to inform a review of the adopted Cherwell Local Plan 2011-2031 which is now five years old. The Local Plan Review is a chance to develop new policies for matters including: the climate emergency; creating a built environment that promotes healthy lifestyles; achieving net increases in biodiversity; supporting town centres; and rural housing. and rural housing.

and rural housing.

The Options Consultation Paper proposes a place and people-based vision for the district with a focus on developing a sustainable local economy, meeting the climate change challenge and healthy place shaping. The paper includes a place-based discussion of Banbury, Bicester, Kidlington, Upper Heyford and the rural areas.

The Options Consultation Paper is being published and comments are invited. The Options Paper and related documents, including an interim Sustainability Appraisal Report and representation form, are available to view online at www.cherwell.gov.uk/planningpolicyconsultation.

Inspect the Documents

Online at www.cherwell.gov.uk/planningpolicyconsultation.

Online at: www.cherwell.gov.uk/planningpolicyconsultation If anyone has difficulty accessing the documents online, they can contact the Planning Policy Team for assistance or 01295 227985 or email planning policy@cherwell-dc.gov.uk During opening hours at:

Cherwell District Council Offices, Bodicote House White Post Road, Bodicote, Banbury, OX15 4AA Banbury Library, Marlborough Road, Banbury, OX16 5DB

Woodgreen Library, Woodgreen Leisure Centre. Woodgreen Avenue, Banbury, OX16 0AT Bicester Library, Franklins House, Wesley Lane, Bicester. OX26 6JU

Kidlington Library, Ron Groves House, 23 Oxford Road, Kidlington, OX5 2BP

Adderbury Library, Church House, High Street, Adderbury

Deddington, OX15 0SH

Hook Norton Library, High Street, Hook Norton, OX15 5NH

Comments on the Options Consultation Paper and the interim Sustainability Appraisal Report can be made online via: https://letstalkcherwellgov.uk.engagementhq.com or can be sent: By email to PlanningPolicyConsultation@cherwell-dc.gov.uk Or by post to:

Or by post to:
Planning Policy Team, Planning Policy, Conservation
and Design, Cherwell District Council, Bodicote House,
Bodicote, Banbury, OX15 4AA.
Comments should be received no later than 11.59pm on
Wednesday 10 November 2021. Any comments received will
be made publicly available. Personal details will be
protected although it may be necessary to disclose these
to a Planning Inspector appointed by the Secretary of State to a Planning Inspector appointed by the Secretary of State at a later date.

VVONNE REES CHIEF EXECUTIVE

### Exchange and Mart

**ADVERTISER** 

29

### **Working together** to help businesses grow

pages viewed every month.\*

### **Bicester Advertiser**

To discuss your requirements:

01865 425467 ravinder.pal@localiq.co.uk

bicesteradvertiser.net LOCALIQ localiq.co.uk To advertise telephone: 01865 420420

or email: reception@nqo.com

Planning Notices | Traffic Notices | Legal Notices | Probate Notices | Other Notices | Church and Religious Notices Tenders and Contracts | Goods Vehicle Operator Licences

### **▶** Planning Notices

CHERWELL DISTRICT COUNCIL PLANNING POLICY CONSULTATION
29 SEPTEMBER 2021 TO 10 NOVEMBER 2021

29 SEPTEMBER 2021 TO 10 NOVEMBER 2021

Planning for Cherwell

Cherwell Local Plan Review – Community Involvement Paper

2: Developing our Options Consultation Paper

Consultation is now being undertaken to inform a review of the adopted Cherwell Local Plan 2011-2031 which is now five years old. The Local Plan Review is a chance to develop new policies for matters including: the climate emergency; creating a built environment that promotes healthy lifestyles; achieving net increases in biodiversity: supporting town centres:

a built environment that promotes healthy litestyles; achieving net increases in biodiversity; supporting town centres; and rural housing.

The Options Consultation Paper proposes a place and people-based vision for the district with a focus on developing a sustainable local economy, meeting the climate change challenge and healthy place shaping. The paper includes a place-based discussion of Banbury, Bicester, Kidlington, Upper Heyford and the rural areas. Upper Heyford and the rural areas

The Options Consultation Paper is being published and comments are invited. The Options Paper and related documents, including an interim Sustainability Appraisal Report and representation form, are available to view online at www.cherwell.gov.uk/planningpolicyconsultation.

Inspect the Documents
Online at: www.cherwell.gov.uk/planningpolicyconsultation If anyone has difficulty accessing the documents online, they can contact the Planning Policy Team for assistance on 01295 227985 or email planning.policy@cherwell-dc.gov.uk.

01295 227/985 or email planning.policy@cherwell-dc.gov.uk.
During opening hours at:
Cherwell District Council Offices, Bodicote House,
White Post Road, Bodicote, Banbury, OX15 4AA
Banbury Library, Marlborough Road, Banbury, OX16 5DB
Woodgreen Library, Woodgreen Leisure Centre,
Woodgreen Avenue, Banbury, OX16 0AT
Bicester Library, Franklins House, Wesley Lane, Bicester,
OX26 AUI.

Kidlington Library, Ron Groves House, 23 Oxford Road, Kidlington, OX5 2BP

Adderbury Library, Church House, High Street, Adderbury, OX17 3LS

Deddington Library, The Old Court House, Horse Fair, Deddington, OX15 0SH Hook Norton Library, High Street, Hook Norton, OX15 5NH

**Submitting Comments** 

Comments on the Options Consultation Paper and the interim Sustainability Appraisal Report can be made online via: https://letstalkcherwellgov.uk.engagementhq.com or can be sent: By email to PlanningPolicyConsultation@cherwell-dc.gov.uk

Or by post to:
Planning Policy Team, Planning Policy, Conservation and Design, Cherwell District Council, Bodicote House, Bodicote, Banbury, OX15 4AA.
Comments should be received no later than 11.59pm on Wednesday 10 November 2021. Any comments received will be made publicly available. Personal details will be protected although it may be necessary to disclose these to a Planning Inspector appointed by the Secretary of State, at a later date.
YVONNE REES, CHIEF EXECUTIVE

### **Probate Notices**

MARGARET DOROTHY BURDETT (DECEASED)
Pursuant to the Trustee Act 1925 any persons having a claim against or an interest in the Estate of the above named, late of 3 Cherwood House Cottages, Cherwood Close, Caversfield, Blosster, OX27 80A, who died on 16/07/2000 are required to cend Close, Caversheld, Biossler, CXZ/ RUA, Wind died on 15/07/2020, are required to send written particulars thereof to the undersigned on or before 01/12/2021, after which date the Estate will be distributed having regard only to the claims and interests of which they have had notice.

MOODSTOCK SOLICITORS, First Floor, 32 New Road, Woodstock, Oxfordshire, OX20 1PB

### RUTH JUNE PHIPPS (DECEASED)

Pursuant to the Trustee Act 1925 any persons having a claim against or an interest in the Estate of the above named, late of 17 Hillsborough Road, Cowley, Oxford, Oxfordshire, OX4 3SN, who died on 03/12/2020, are required to send written particulars thereof to to send written particulars thereof to undersigned on or before 12/2021, after which date the Estate will be distributed having regard only to the claims and interests of which they

BLAKE MORGAN LLP, Seacourt Tower, West Way, Oxford, OX2 0FB



### Exchange **andMart**

### ox jobs.com

To get your vacancy listed, contact us **NOW** on

01865 236 228



### Financial Administrator

DP Architects established in 1989 have one a vacancy to support the Senior Directors

We need a qualified book keeper and financial administrator to assist with the running of the practice.

The role includes daily control, payroll, preparing monthly reports and attending directors meetings.
Candidates should have
experience of using Excel,

hours a week pro rata, based on a full time 40 hour week.

DP Architects are based in a converted listed building in the pretty rural village of

Watlington, which is close to J6 of the M40. As there is minimal public transport, you driving license and car

Interviews will take place from Mid-September - Candidates must have the right to work in this country.

Salary negotiable dependant on experience + 21 days annual leave and bank holidays

DP Architects are an equal opportunities employer.

Please send us your brief CV with covering letter to: DP Architects, The Old Brewery Tap, 3 Shirburn Street, Watlington, Oxon, OX49 5BU

Or email admin@dparchitects.co.uk or call 01491 613066. www.dparchitects.co.uk

Haynes Hanson & Clark

**Haynes Hanson & Clark** 

We are independent wine merchants with

43 years of trading to our name. We are looking for an enthusiastic,

reliable person to join our small team.

We pride ourselves on providing the

highest level of customer service. The successful candidate will be responsible for delivering cases of wine to our equally

important private and trade customers.

It is a physical role.

**Benefits:** 

 Company pension
 Employee discount **Experience required:** 

• delivery driver: 2 years (preferred)

• driving: 3 years (required)

Salary: £22,000.00 plus per year depending

on experience. Based out of Eynsham, Oxfordshire

For further information and to apply

please email: Eynsham@hhandc.co.uk

No agencies



Thursday, September 30, 2021

### **Bookkeeper**

We are looking for an experienced Bookkeeper to assist in managing our day-to-day accounting and finance requirements.

Salary: Up to £35,000.00 per year

We require an HR Officer who has the ability to attain a clear understanding of business objectives and be able to devise and implement policies which select, develop, and retain the right staff to meet those objectives.

Salary: Up to £60,000.00 dependant on qualifications and experience,

### **Media and Marketing Administrator**

We require an Administrator to help boost online presence and internal culture by a means of consistent communications.

Salary: £25,000.00-£30,000.00

### **APPRENTICE ENGINEER REQUIRED!**



Become a skilled engineer Learn to programme and operate cnc machines. milling turning, eroding+manual machines, computer instruction College course included to assist your education

Working for industries, aerospace electronics, automotive. Medical

Skilled machinist required!

Operate and programme cnc machines. lathes, mills, eroding. + Manual machines Sectors of work covered aerospace, medical, automotive, film industry.

Extra training given

40 Hours p/w 24 days holiday + b/h

To apply please email nealewhittall@heathrowprecision.Com



If you have diabetes and numbness, tingling or pain in your feet or hands, you may be eligible to participate in a study at the University of Oxford looking at the mechanisms

genetic characteristics.

**7** 07786276103



A voice for the people of **Oxford** 

pages viewed every month.

\*Source: JICREG October 2018

### **Oxford Mail**

To discuss your advertising:

01865 425467

Exchange

### **DIABETIC NEUROPATHY?**

eligible to participate in a study at the University of Oxford looking at the mechanisms causing nerve related changes in sensation.

Participation involves a single appointment at the John Radcliffe Hospital (3 hours, travel expenses covered). You will be examined with a detailed neurological examination, questionnaires and tests for your nerve function. We may also take a blood and a small skin sample to determine associations between pain, the integrity of your nerve fibres and

For further details please contact

### **Appendix 8 Press Releases**



People will soon be able to have their say to help shape policies on the future development of homes, workplaces, and infrastructure in north Oxfordshire.

Published: Wednesday, 8th September 2021

Cherwell District Council's adopted Local Plan is the key document that guides development in the district. Work is underway to create a new plan, covering the period to 2040.

At a meeting on Monday 6 September, the council's Executive gave the green light to an options paper, which will be going out for public consultation from 29 September.

Councillor Colin Clarke, Lead Member for Planning, said: "This options paper doesn't propose new sites for development or set targets for the number of homes that may be needed. Instead, it asks people to have their say on what the key themes of future planning policies should be."

The council's current Local Plan is now five years old and there is a new national and local context emerging. The Local Plan review is a chance to develop new policies for matters including: the climate emergency; creating a built environment that promotes heathy lifestyles; achieving net increases in biodiversity; supporting town centres; and rural housing.

The council also intends that its new Local Plan will be a key strategy to drive the district's recovery from pandemic restrictions.

The options paper proposes a place and people based vision for the district with a focus on developing a sustainable local economy, meeting the climate change challenge, and healthy place shaping. The paper includes a place-based discussion for Banbury, Bicester, Kidlington, Upper Heyford and the rural areas.

Cllr Clarke added: "We are still at a very early stage of the plan-making process. The council anticipates consulting on a draft Local Plan in 2022 and then submitting it to the Planning Inspectorate for examination in 2023.

"This may all seem a long way off, but the Local Plan is a key document that will have a big effect on our area. We want as many residents as possible to have their say and help shape the future of housing, infrastructure and the local environment for the years to come."

The consultation will start on 29 September and run for six weeks.

### **News RSS feed**

News in 2021

January
February
March
April
May
June
July
August
September

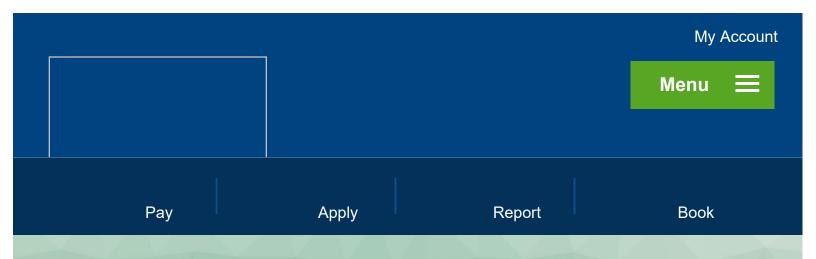
### Archives by year

2021 2020 2019

### Share this page







### Call for views on choices to shape Cherwell's future

Home Latest news Call for views on choices to shape Cherwell's future

The big issues and choices that will shape north Oxfordshire for years to come have been sketched out in a key document, ready for residents to have their say.

Published: Wednesday, 29th September 2021

Cherwell District Council's Local Plan options paper goes out for public consultation on Wednesday 29 September. It is a chance for people to voice their views on a vision of the future of the district and is part of the process of writing a new Local Plan.

### Councillor Colin Clarke, Lead Member for Planning, said:

"Our policies for climate change, housing, town centres, infrastructure and much more will all be crystallised in our new



Local Plan. It is early days in the process of writing the plan, so we are asking residents to have their say on a suggested vision for it.

"The responses we receive will help shape the plan – a vital piece of council policy."

The plan will address needs and opportunities for the future. It will set a base for conserving and enhancing the environment and mitigating and adapting to climate change. It will support well designed and healthy places.

The community involvement options paper is open for comments from 29 September - 10 November 2021. The council wants to hear people's views on:

- the draft vision for the future and how this could be delivered;
- proposed options for new planning policies; and
- local profiles for Banbury, Bicester, Kidlington, Upper Heyford and our rural areas, as a way of promoting discussion of their futures.

Residents, businesses, and other local stakeholders can all have their say through the council's new consultation platform at <a href="letstalk.cherwell.gov.uk/cherwell-local-plan-review">letstalk.cherwell.gov.uk/cherwell-local-plan-review</a>.

### Get the latest news direct to your inbox

Sign up for Cherwell Link

### **News RSS feed**

News in 2021

January

February

March

April

May

June

July

August

September

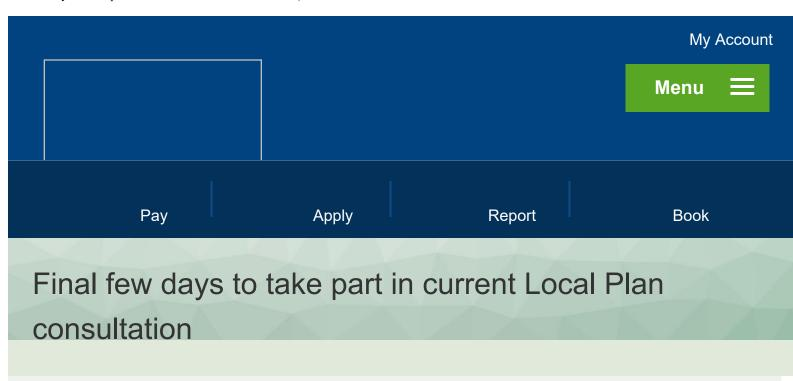
### Archives by year

2021 2020 2019

### Share this page







Home Latest news Final few days to take part in current Local Plan consultation

People are being reminded to have their say on the big issues that will shape the future of north Oxfordshire, as an important stage of consultation on Cherwell District Council's new Local Plan draws

Published: Friday, 5th November 2021

The plan will include a vision for the future as well as policies to guide the development of homes, workplaces, green spaces, and infrastructure. Members of the public are invited to have their say on an options paper before 11.59pm on Wednesday 10 November 2021.



Councillor Colin Clarke, Lead Member for Planning, said: "We are consulting on an options paper that lays out the big choices

that we will have to make when we write our next Local Plan. That plan will be a cornerstone of local policy, setting out where future new homes and infrastructure may be built, and defining key elements of our response to the climate emergency and COVID.

"The new plan will cover the period to 2040, so those policies will affect local peoples' lives for quite a period of time. The options paper contains accessible sections organised by themes, which spell out the

key issues, and present the choices that the council needs to make. It is important that we capture local people's views, so we are really encouraging people to have their say."

The council's current adopted Local Plan is now five years old. The process of creating a new plan is a chance to develop new policies for matters including: the climate emergency; creating a built environment that promotes heathy lifestyles; achieving net increases in biodiversity; supporting town centres; and rural housing.

The council wants to hear people's views on:

- the draft vision for the future and how this could be delivered;
- · proposed options for new planning policies; and
- local profiles for Banbury, Bicester, Kidlington, Upper Heyford and our rural areas, as a way of promoting discussion of their futures.

The current consultation has been running since 29 September. The council anticipates consulting on a draft Local Plan in 2022 and before submitting it to the Planning Inspectorate for independent examination in 2023.

Residents, businesses, and other local stakeholders can all have their say through the council's new consultation platform at <u>Let's Talk Cherwell</u>.

Let's Talk Cherwell

### Get the latest news direct to your inbox

Sign up for Cherwell Link

### **News RSS feed**

News in 2021

January
February
March
April
May
June
July
August
September

Archives by year

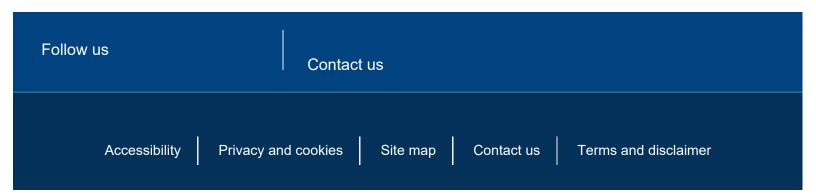
2021 2020 2019

Share this page

October

November





Final few days to take part in current Local Plan consultation | Cherwell District Council

2021 © Cherwell District Council Bodicote House, Bodicote, Banbury OX15 4AA

Designed and Powered by Jadu.

# **Appendix 9 Local Press Articles**

News > People

# Here's how you can have your say on future planning policies for the Banbury area

People will soon be able to have their say to help shape policies on the future development of homes, workplaces, and infrastructure in north Oxfordshire.

#### By Matt Elofson

Thursday, 9th September 2021, 9:29 am Updated

Thursday, 9th September 2021, 9:30 am



Cherwell District Council's adopted Local Plan is the key document that guides development in the district.

Work is underway to create a new plan, covering the period to 2040.


At a meeting on Monday September 6, the council's Executive gave the green light to an options paper, which will be going out for public consultation from September 29.

Councillor Colin Clarke, Lead Member for Planning, said: "This options paper doesn't propose new sites for development or set targets for the number of homes that may be needed. Instead, it asks people to have their say on what the key themes of future planning policies should be."

**ADVERTISING** 

Sponsored Links

Recommended by outbrain



The council's current Local Plan is now five years old and there is a new national and local context emerging. The Local Plan review is a chance to develop new policies for matters including: the climate emergency; creating a built environment that promotes heathy lifestyles; achieving net increases in biodiversity; supporting town centres; and rural housing.

The council also intends that its new Local Plan will be a key strategy to drive the district's recovery from pandemic restrictions.

The options paper proposes a place and people based vision for the district with a focus on developing a sustainable local economy, meeting the climate change challenge, and healthy place shaping. The paper includes a place-based discussion for Banbury, Bicester, Kidlington, Upper Heyford and the rural areas.


Cllr Clarke added: "We are still at a very early stage of the plan-making process. The council anticipates consulting on a draft Local Plan in 2022 and then submitting it to the Planning Inspectorate for examination in 2023.





People will soon be able to have their say to help shape policies on the future development of homes, workplaces, and infrastructure in north Oxfordshire.

"This may all seem a long way off, but the Local Plan is a key



Local Plan Banbury Oxfordshire

document that will have a big effect on our area. We want as many residents as possible to have their say and help shape the future of housing, infrastructure and the local environment for the years to come."

The consultation will start on 29 September and run for six weeks.

News > People

#### Call for views on choices to shape Cherwell's future

The big issues and choices that will shape north Oxfordshire for years to come have been sketched out in a key document, ready for residents to have their say.

#### By Matt Elofson

Wednesday, 29th September 2021, 11:41 am Updated Wednesday, 29th September 2021, 11:44 am

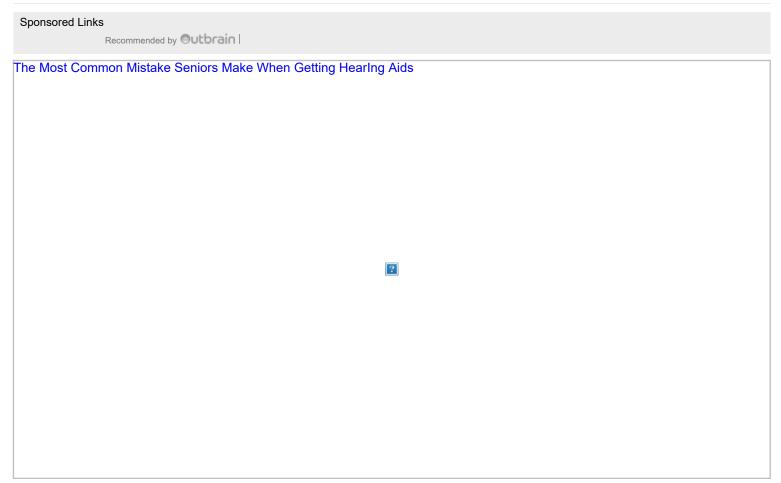


Cherwell District Council's Local Plan options paper goes out for public consultation on Wednesday September 29. It is a chance for people to voice their views on a vision of the future of the district and is part of the process

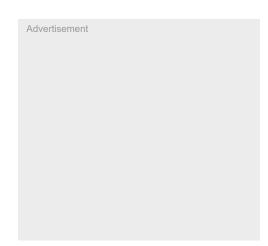
of writing a new Local Plan.

Cllr Colin Clarke, lead member for planning, said: "Our policies for climate change, housing, town centres, infrastructure and much more will all be crystallised in our new Local Plan. It is early days in the process of writing the plan, so we are asking residents to have their say on a suggested vision for it.

"The responses we receive will help shape the plan - a vital piece of council policy."



The Most Common Mistake Seniors Make When Getting HearIng Aids Compare Hearing Aids | Sponsored



The plan will address needs and opportunities for the future. It will set a base for conserving and enhancing the environment and mitigating and adapting to climate change. It will support well designed and healthy places.

ADVERTISING

The community involvement options paper is open for comments from 29 September - 10 November 2021. The council wants to hear people's views on: the draft vision for the future and how this could be delivered; proposed options for new planning policies; and local profiles for Banbury, Bicester, Kidlington, Upper Heyford and our rural areas, as a way of promoting discussion of their futures.

Residents, businesses, and other local stakeholders can all have their say through the council's new consultation platform at <a href="letstalk.cherwell.gov.uk/cherwell-local-plan-review">letstalk.cherwell.gov.uk/cherwell-local-plan-review</a>



Cherwell District Council's Local Plan options paper goes out for public consultation on Wednesday September 29.

Cherwell District Council

Oxfordshire

Local Plan



## A consultation is about to begin which will feed into work that is currently underway to create a new Local Plan

What do you think the key themes of future planning policies should be in our district?

Cherwell District Council are about to begin a consultation to help them shape their policies on the future development of homes, workplaces, and infrastructure here in north Oxfordshire. At a meeting on Monday evening the council's Executive gave the green light to an options paper, which will be going out for public consultation at the end of this month.

The consultation will feed into work that is currently underway to create a new Local Plan. This, when adopted, will guide the decisions on development in our area up to 2040.

Councillor Colin Clarke, Lead Member for Planning, said: "This options paper doesn't propose new sites for development or set targets for the number of homes that may be needed. Instead, it asks people to have their say on what the key themes of future planning policies should be."

The council's current Local Plan is now five years old and there is a new national and local context

emerging. The Local Plan review is a chance to develop new policies for matters including: the climate emergency; creating a built environment that promotes heathy lifestyles; achieving net increases in biodiversity; supporting town centres; and rural housing.

The council also intends that its new Local Plan will be a key strategy to drive the district's recovery from pandemic restrictions.

The options paper proposes a "place and people based" vision for the district with a focus on developing a sustainable local economy, meeting the climate change challenge, and healthy place shaping. The paper includes a place-based discussion for Banbury, Bicester, Kidlington, Upper Heyford and the rural areas.

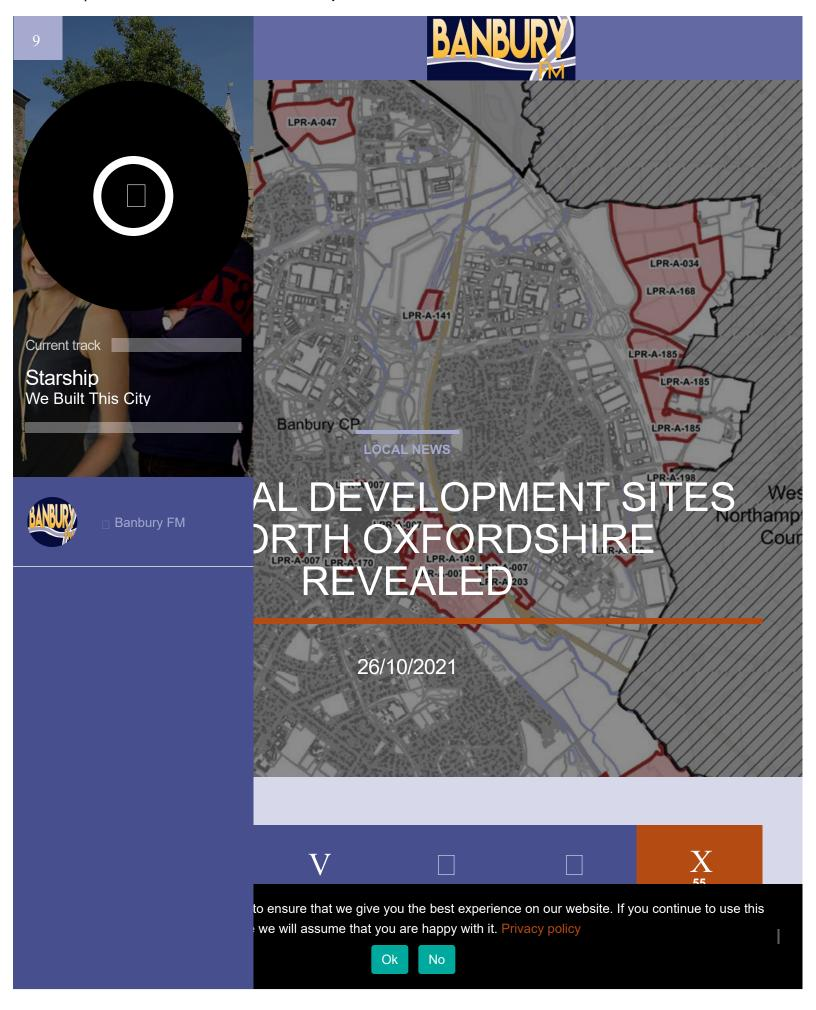
Cllr Clarke added: "We are still at a very early stage of the plan-making process. The council anticipates consulting on a draft Local Plan in 2022 and then submitting it to the Planning Inspectorate for examination in 2023.

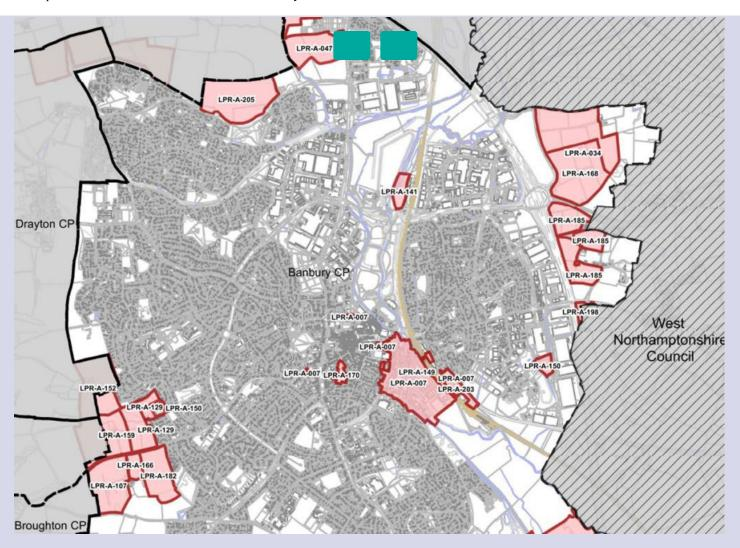
The consultation will start on September 29 and runs for six weeks.

Published: 08/09/2021 12:33pm by Banbury FM Newsteam

#### READER'S OPINIONS







## Over 770 hectares of land has been offered in the north of the Cherwell District, across the town and villages

Land owners and developers have submitted over 100 different sites in the north of the Cherwell district which they are offering for new housing developments. The offers of land come as part of the first stage of creating a new local plan for the area.

Cherwell District Council has begun a consultation and is now seeking our views.

Most of the proposed sites are currently farm fields, spread across the 30 northern parishes at the top of the Cherwell area, and Banbury town.

The land offered is over 770 hectares – enough room for over 30,000 new houses. Currently none of the sites is earmarked for development and only those that are selected for inclusion in the new Local Plan will be built upon.

Potential green field locations in Banbury, if approved, would further expand the town, with sites encroaching into Drayton and Hanwell Parishes and further development wrapping around the

western side of Bodicote. To the north of town the fields around the crematorium up to the M40 have been proposed, whilst sites to the east of the A361 at the M40 junction 11 would take development right to the Northamptonshire county border.

Whilst most of the sites are proposed for new housing, a number have been suggested for commercial use. In the centre of Banbury the existing car park site between Calthorpe Street and Malborough Road has been suggested for mixed use, whilst two fields straddling the canal behind the Longford Park development have been offered for "community / leisure / recreation". Four town centre sites are indicated as being potential sites for "travellers".

26 potential sites within Banbury have been suggested by land owners and developers, of which 9 are a change from their current usage and 17 are new locations.

Away from the town, twelve potential sites have been proposed around Adderbury including a large 60 hecatre site between Twyford and the M40, stretching from the Kings Sutton Road to the Aynho Road.

Eight suggested sites in Bloxham include a further extension to building along the Milton Road stretching into the Milton Parish.

Amongst the 9 proposed sites in Deddington parish is the suggestion of further building to the north of the village on the Oxford Road.

Whilst most parishes have some development sites suggested, no sites have been proposed in Broughton, Claydon and Clattercote, Epwell, Horley, Mollington, Tadmarton and Wiggington.

A large number of other sites have been suggested in the south of the Cherwell District.

At the moment none of the proposed new sites are likely to be developed, but being accepted in the new local plan would mean they would be built upon.

Within the Local Plan consultation document Cherwell says it doesn't currently know how many homes it will be required to provide each year as the numbers for the period up to 2040 are yet to be set by the Oxfordshire Plan. They warn that "it is likely to be above the standard methodology set by government, which for Cherwell is currently 756 homes per year."

The council's existing 2015 Plan provides enough homes for the period up to 2031. The current review will need to ensure they have "a deliverable supply to cover the new plan period and that the plan period and vision accommodates any need for longer term delivery."

Between 2011 and 2021 9,806 dwellings were built in Cherwell at an average of 980 homes per

year. This has accelerated in recent years and since 2016 completions have averaged 1,265 per year.

The Council says it has over 8,000 homes with permission that have yet to be built and further land capable of accommodating nearly 8,500 homes which has already been allocated for development.

The consultation on the new Local Plan is open now and we are invited to have our say. Full details are available here and the survey is here.

Proposed sites submitted for inclusion in the local plan in your area:

- Adderbury 12 sites covering 109.28 hectares. See the map.
- Banbury 26 sites covering 290.61 hectares. See the map.
- Barfords 1 sites covering 0.41 hectares. See the map.
- Bloxham 8 sites covering 56.31 hectares. See the map.
- Bodicote 1 sites covering 4.5 hectares. See the map.
- Bourtons 7 sites covering 10.02 hectares. See the map.
- Broughton 0 sites. See the map.
- Claydon with Clattercote 0 sites. See the map.
- Cropredy 3 sites covering 15.67 hectares. See the map.
- Deddington, Clifton and Hempton 9 sites covering 38.03 hectares. See the map.
- Drayton 3 sites covering 45.16 hectares. See the map.
- Epwell 0 sites. See the map.
- Hanwell 1 sites covering 20.86 hectares. See the map.
- Hook Norton 4 sites covering 19.56 hectares. See the map.
- Horley 0 sites. See the map.
- Hornton 1 sites covering 0.35 hectares. See the map.
- Milcombe 6 sites covering 28.34 hectares. See the map.
- Milton 2 sites covering 17.66 hectares. See the map.

- Mollington 0 sites. See the map.
- North Newington 3 sites covering 10.6 hectares. See the map.
- Shennington and Alkerton 1 sites covering 2.8 hectares. See the map.
- Shutford 2 sites covering 4.79 hectares. See the map.
- Sibford Ferris 3 sites covering 29.71 hectares. See the map.
- Sibford Gower 2 sites covering 12.26 hectares. See the map.
- South Newington 1 sites covering 2.28 hectares. See the map.
- Swalcliffe 1 sites covering 22.11 hectares. See the map.
- Tadmarton 0 sites. See the map.
- Wardington 2 sites covering 15.4 hectares. See the map.
- Wiggington 0 sites. See the map.
- Wroxton 4 sites covering 13.6 hectares. See the map.

#### **READER'S OPINIONS**

#### Elspeth Davis On 26/10/2021 at 7:44 pm

What are the proposed road expansions.

With all these proposed developments traffic through Banbury will get worse.

Also cycle/ pedestrian routes need to be added. Not enough infrastructure. Another m40 access needed



#### Twanette Christie On 26/10/2021 at 7:48 pm

Shocking destruction of the environment. You should be ashamed of yourself to even consider these proposals.

Reply

#### Denise Mobbs On 27/10/2021 at 9:09 am

I completely agree.

Take a look at the ongoing destruction of Adderbury. We will shortly be within one field of what was once Bodicote (now part of Banbury in all be name) with phase 2 of Longford Park which will partially reside inside the Parish of Adderbury. Our Neighbourhood plan has just been ignored at a Planning Appeal meeting to build 40 homes in a 'unsustainable' location .CDC were convinced that they had fulfilled their 5 year housing allocation but had to remove their objections when dates & numbers were made a moving target.

We will lose views in a area of designated high 'landscape value' to the Conservation Area & Grade 1 Listed Church in West Adderbury . West Adderbury Residents Association fought hard in objecting to this in trying to protect such a valued asset for the generations to come .

It would be helpful if Parish Councils stated their objections in a substantive way ,with community engagement involved in order that the whole parish is made aware & the best opportunity is taken prevent such a loss.

'New paths' are all very well, one item promised in the form of 106 Funding from developers to Parish Councils, but have they asked residents if they would rather have a path that hasn't been missed in 60 years as compensation for destruction of the above?

Loss of wildlife habitats, more congested roads, loss of green fields & open spaces.

The infrastructure will not support this huge pace in developments & the damage to villages will be irreversible.

Reply

#### L.+Feeley On 31/10/2021 at 11:35 pm

Totally agree with the above, what about the increase in services and doctors we are already having trouble coping with, what about more established policing, which have been reduced, increased crime, and drug dealers and how these problems arising from not having been good at the design stage, and made roads totally unsuitable for cycle lanes, buses, more practical ie Oxford road, and bankside dam right dangerous! With cars coming towards you from the other side! Build within our structures. Flooding and the ancient walls have already been lost due to housing new developments, these guttering and gullies were used to help excess water to help drain into a network again has not been cleared and maintained by farmers, or by councils, at the sides of roads trees hiding signs, because they have not been maintained for years. So your proposing to make this even worse? Terrible bus routes and service cleaner air, electric buses that will be cleaner but more expensive. No more Big developers,! We can build Emergancy housing for minimal cost, and have eco friendly homes for younger struggling families, with gardens, no more flats which will further isolating single people, stripping them of space to have healthier mental health, you will see this developing problem soon enough.

Reply

#### Jean. Andrews. On 27/10/2021 at 12:56 pm

Couldn't agree with you more. Should not be allowed.

Reply

#### John Taylor On 06/11/2021 at 9:04 am

Totally agree seems everyone votes in the corrupt Tory party to carry on their sleaze, and this is a good earner for them again. Meanwhile there's no Police, can't see a doctor, shops decimated, more environment damage

Reply

#### Merrilyn Lucas On 26/10/2021 at 8:58 pm

Before considering building anymore houses, we need a new hospital with a proper maternity unit to cater for all the new family's who will occupy these houses.

Reply

#### Rachel On 26/10/2021 at 11:04 pm

Shocking development proposal for Deddington and other villages. Would destroy not only the character of the community but the wildlife habitats. Is this the legacy we want for our children?

Reply

#### Julie Johnson On 27/10/2021 at 9:56 pm

Environmental vandalism and addressing none of the infrastructure needs that are so desperately needed. Ironic that this is a Conservative seat – nothing is conserved, they have no values other than profit.

Reply

#### D S On 10/11/2021 at 9:41 am

#### STOP BUILDING.

Drs, hospital, dentists can't cope as is it.

That's without all the environment issues, concrete over greenland areas will not help with the floods. Wildlife, trees.

Absolutely disgusting to even think of doing all these things for overpriced housing. Totally shameful.

Reply

#### Charlotte On 10/11/2021 at 4:29 pm

Huge concern on the impact of extra housing – GP surgeries, hospitals and healthcare cannot cope as it is. Are you researching what impact this will have on the already very stretched services.

Reply

#### Peter Entwistle On 11/11/2021 at 3:06 pm

Same sentiments to those already listed. What are we thinking? For those with their heads in the sand please read the following link regarding biodiversity loss in the uk .... <a href="https://earth.org/ukbiodiversity-loss/">https://earth.org/ukbiodiversity-loss/</a>. We need to protect what little is left and minimise further destruction in the Cherwell area and beyond.

Reply

#### Callow On 14/11/2021 at 7:15 pm

Amazing how so many people, myself included, are completely against the building work. Infact, I am yet to meet someone in favour of any of it, but I can bet my life it will still be approved and even more of our countryside and our wildlife will be destroyed. The system is so corrupt and far too many back hand deals over ride the opinions of those this affects. We are supposed to saving our planet, not destroying it even more!!!!

Reply

Leave a Reply

## Consultation starts over Cherwell Local Plan review

Posted by Alan Bunce | Sep 10,

2021 | Environment, Industrial, Infrastructure, Leisure, News, Office, Oxfordshire, Plan, Residential,



Consultation starts at the end of September on an options paper for the new Local Plan for the Cherwell district.

The council's executive approved a recommendation to publish the paper at its September 6 meeting.

Consultation will start on September 29 and last for six weeks. The new Local Plan will cover the period to 2040.

Cllr Colin Clarke, lead member for planning, said: "This options paper doesn't propose new sites for development or set targets for the number of homes that may be needed.

"Instead, it asks people to have their say on what the key themes of future planning policies should be."

The council's current Local Plan is now five years old but the council says the review offers a chance to develop new policies for matters including the climate emergency, a built environment that promotes heathy lifestyles, achieving net increases in biodiversity, supporting town centres and rural housing.

The council also intends its new Local Plan will help the district's recovery from pandemic restrictions.

The paper will look at individual towns including Banbury, Bicester, Kidlington, Upper Heyford and rural areas.

Cllr Clarke added: "We are still at a very early stage of the plan-making process. The council anticipates consulting on a draft Local Plan in 2022 and then submitting it to the Planning Inspectorate for examination in 2023.

"This may all seem a long way off, but the Local Plan is a key document that will have a big effect on our area."

Image: Former RAF Upper Heyford. Thomas Nugent, CC BY-SA 2.0 <a href="https://creativecommons.org/licenses/by-sa/2.0">https://creativecommons.org/licenses/by-sa/2.0</a>, via Wikimedia Commons

# Appendix 10 Cherwell Link September 2021



#### In this section

- 1 Pick your spot to cheer on the Women's Tour
- 2 Breezing back in the saddle
- 3 Call for views to help shape district's future
- 4 Holiday hubs back with a bang
- 5 Feed back to help improve health and care services
- 6 Festive fortnight celebrates new beginnings
- 7 Changes to on-street parking enforcement
- 8 Saturday music sessions
- 9 The mechanics sparking a chain reaction
- Help getting waste to the right place

#### Call for views to help shape district's future

You will soon be able to have your say to help shape policies on the future development of homes, workplaces and infrastructure in our area.

Our Local Plan is the key document that guides development in the district. When people and developers apply to us for planning permission, we use the plan to help evaluate their proposals.

The current Local Plan was adopted back in 2015, and work is underway to create a new one, covering the next 20 years.


The consultation will start on 29 September and runs for six weeks, until the 10 November. It is centred on a document called an options paper, which is the second of our community involvement papers. It asks you for your views on what the key themes of future planning policies should be.

#### **Themes**

The options paper suggests a vision for the future of the district, covering themes such as:

- the climate emergency
- promoting heathy lifestyles through the way we design new developments
- biodiversity
- supporting town centres
- rural housing

The council also wants its new Local Plan to help drive the district's recovery from pandemic restrictions.



#### Local areas

The options paper proposes a place and people-based vision for the district with a focus on developing a sustainable local economy. It also includes place-based discussions of Banbury, Bicester, Kidlington, Upper Heyford and the rural areas.

#### What's next

The consultation papers will be available from 29 September on our Have Your Say page.

#### Have your say

Councillor Colin Clarke, Lead Member for Planning, said: "We are still at a very early stage of the plan-making process. The council anticipates consulting on a draft Local Plan in 2022 and then submitting it to the Planning Inspectorate for examination in 2023.



"This may all seem a long way off, but the Local Plan is a key document that will have a big effect on our area. We want as many residents as possible to have their say and help shape the future of housing, infrastructure and the local environment for the years to come."

#### Related documents

News

#### Share this page







**Previous** 

Breezing back in the saddle

Next
Holiday hubs back with a bang

Was this page useful?

Yes

VO

